

Forest monitoring & climate action in Africa, overview of NFM-REDD+ work

CBIT International Technical Webinar | Forest Data and Transparency: 'Zoom in' on the Experience of the Democratic Republic of the Congo

23 September 2020











Forest Monitoring



REDD+ and Measurement, Reporting and Verification

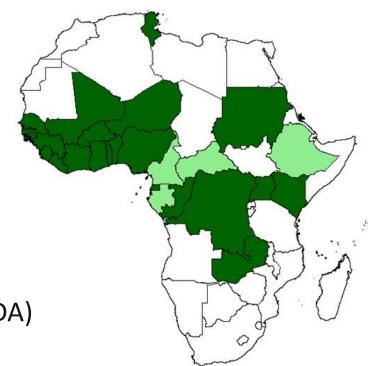
Côte d'Ivoire, Congo, Zambia (UN-REDD) & Ghana (FCPF)

National Forest Inventories

DR Congo (CAFI), Sudan and Tunisia (WB)

Forest Monitoring Systems

Drivers of D&D in Central Africa (CAFI)
Forest Knowledge Portal in West Africa (SIDA)





Climate Action



Forest Restoration and Land Use Planning

Peatland - Congo and DRC (German Initiative for Climate)
UN Decade on Restoration - Uganda and Kenya (JICA)

Zero deforestation value chains Côte d'Ivoire (GCF)



Community based forestry

Integrated REDD+ Programme - DRC (CAFI)
Sustainable Forest Management - West Africa (SIDA)



Free open-source solutions









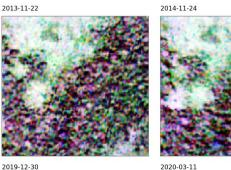
Earth Map


The power of Coogle Earth Engine without coding, A user friendly tool for complex land monitoring
















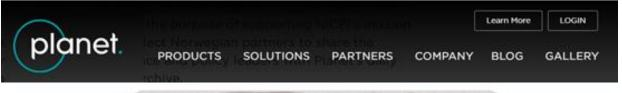


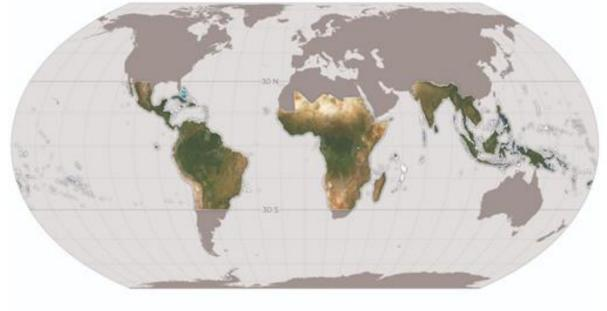




Scaling-up!







Global map showing the extent of monthly Planet Basemaps to be provided through the partnership for tropical forest monitoring. © 2020, Planet Labs Inc. All Rights Reserved.

<u>September 23, 2020:</u>

Planet, KSAT And Airbus Awarded First-Ever Global Contract To Combat Deforestation

NICFI video link

